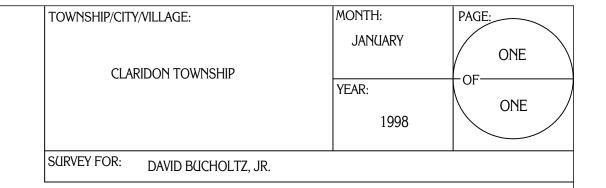

PLAT OF SURVEY PREPARED FOR: DAVID E. BUCHOLTZ, JR.

SUBDIVISION OF D.E. BUCHOLTZ, JR. AND J.E. HURSH VOLUME 942, PAGE 1188






SITUATED IN THE TOWNSHIP OF CLARIDON, COUNTY OF GEAUGA AND STATE OF OHIO AND KNOWN AS BEING PART OF ORIGINAL LOT NO. 1, 2, AND 3, IN SECTION NO. 3 (EAST SURVEY), WITHIN SAID TOWNSHIP.



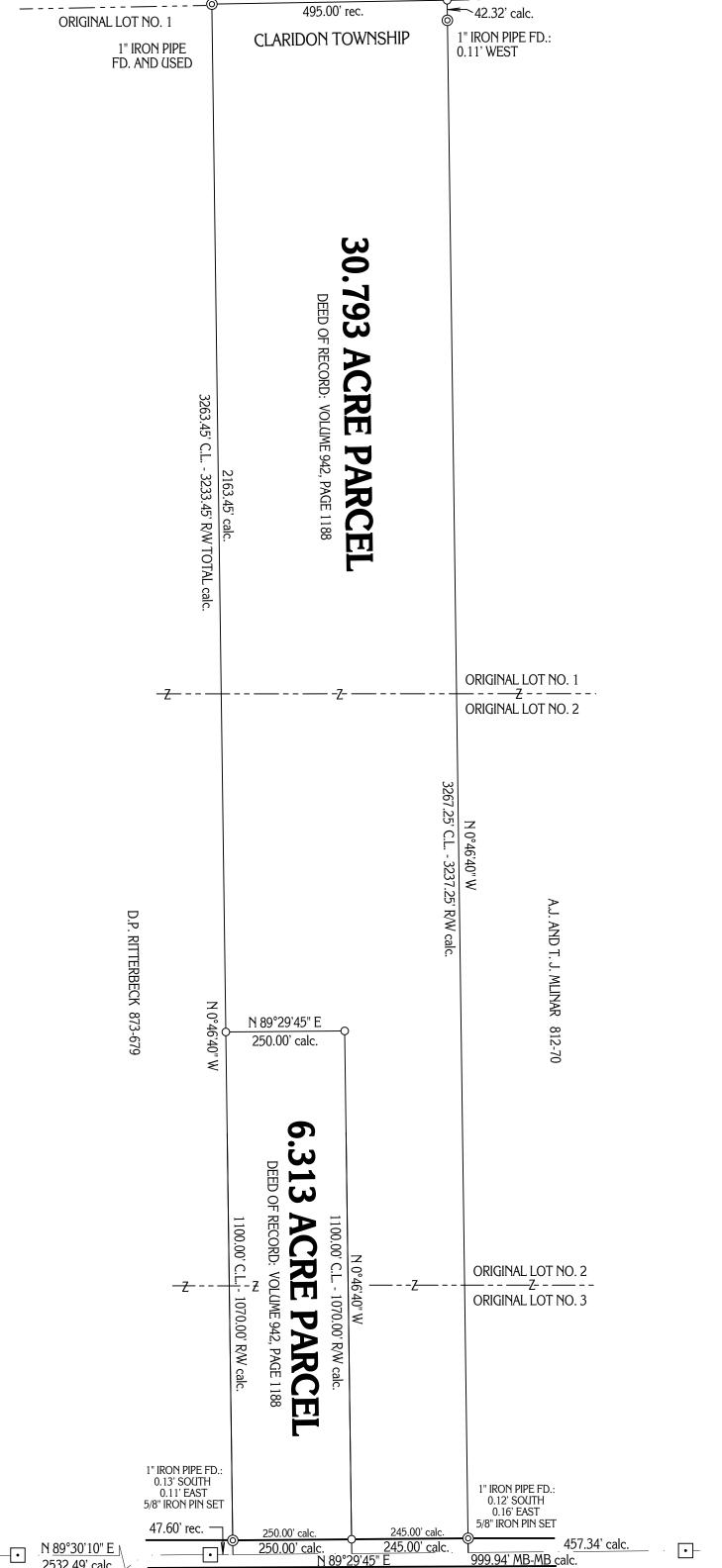
MONUMENTS WERE FOUND OR SET AS INDICATED HEREON.
DISTANCES ARE IN U.S. FEET WITH DECIMAL PARTS.
BEARINGS ARE TO AN ASSUMED MERIDIAN AND INDICATE ANGLES ONLY.

I HEREBY CERTIFY THAT I HAVE SURVEYED THESE PREMISES AND PREPARED THIS PLAT OF SURVEY IN ACCORDANCE WITH THE PROVISIONS OF CHAPTER 4733-37 OF THE OHIO REVISED CODE.





DBK PLAT NO. 503 - 98B



CHARDON - WINDSOR ROAD 60'