
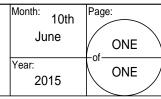
PLAT OF SURVEY OF:

PPN 02-297800, Paul S. Mele and MaryLou Mele

DEED OF RECORD: IN 200500730838, Volume 1780, Page 1489 8385 Tulip Lane





Survey for:

Paul S. Mele and MaryLou Mele

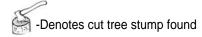
interior angles only

ASSUMED NORTH

Assumed meridian to calculate

100 75 50 25 0 100 200

GRAPHIC SCALE: 1" FOLKALS 100'



-Denotes point obtained from magnetic location (audio detection of ferrous - magnetic material)

c. -Denotes calculated measurement p. -Denotes plat measurement fd. -Denotes found monument PPN -Denotes permanent parcel number IN -Denotes instrument number $\frac{1}{2}$ /C.L. -Denotes centerline R/W -Denotes right-of-way (margin)

 △ - Denotes delta angle R -Denotes radius distance T -Denotes tangent distance
 L -Denotes length distance LC -Denotes chord distance LCB -Denotes chord bearing

BASIS OF BEARING

The basis of bearing of this survey was based on the bearings shown on The Dalebrook Estates Subdivison Plat (Volume 7, Page 8-8A)



. Curve Data ∆38°32'00" p. R=1494.35 P. TULIP LANE T=522.33 C. L=1005.00' P. LC=986.16' P. LC=986.16' P. LCB=N 85°53'55" W 5/8" iron pin under pine tree root fd. 5/8" iron pin fd. and used 165.00' P. 5/8" iron pin fd. and used 5/8" iron pin . fd. and used Sublot , 90.00, b. Sublot No. 39 N74°50'05" E No. 40 PPN 02-255600 15.00' P. 1.601 ACRE N 15°09'55" Misc. debris en Earl G. Christian, Jr. and **PARCEL** Kathleen A. Christian IN 201200839895 Volume 1922, Page 329 PPN 02-297800 Sublot 8399 Tulip Lane Paul S. Mele and No. 38 MaryLou Mele PPN 02-403660 IN 200500730838 Thomas A. DeAngelo and Volume 1780, Page 1489 Sally J. DeAngelo 8385 Tulip Lane Volume 1315. Page 922 W.A. Eaton's 8363 Tulip Lane DALEBROOK ESTATES SUBDIVISION Plat Volume 7, Page 8-8A Cut tree **ENCROACHMENTS** encroachment (see note) 5/8" iron pin 1.) A 6" cherry tree stump was 5/8" iron pin fd. and used found freshly cut, 39.6 feet N 89°13'46" E 191.00' p. fd. and used northwest of the southwesterly property corner, and 0.1 feet to 0.7 feet east of property line. A1 А3 A4 A5 A6 2.) Misc. debris (tree stumps. BLOCK "A" deadfall, limbs, ect.) have been pushed / dumped east of the The Lake Lucerne Land Company's LAKE LUCERNE SUBDIVISION NO. 1 property line. Plat Volume 2, Pages 21-24

BASIS OF RESEARCH AND RECORDS

All county ownership research data and previous survey records were obtained from The County Recorder's Office and Map Room. All county centerline and right-of-way data was obtained from The County Engineer's Office.

All state centerline and right-of-way data was obtained from The Ohio Department of Transportation Records.

SURVEYOR'S CERTIFICATION

I certify to:

Paul S. Mele and MaryLou Mele

that I have surveyed these premises and prepared this Plat of Survey in accordance with the provisions of Chapter 4733-37 of The Ohio Revised Code Governing Land Surveys in The State of Ohio.

The bearings shown hereon are based on an assumed meridian and indicate angular relationships only. Distances are based on U.S. feet with decimal parts.

The above certification is intended only to those parties named herein, and is valid only when accompanied by an original signature below. In accordance with the provisions of Chapter 2305.09(e) of The Ohio Revised Code, the Statute of Limitations of this Survey hereby expires four (4) years from the date shown hereon.

The undersigned has not been provided a Title Examination and this Survey is based only on the documents shown hereon. No liability is assumed for the existence of any other documents that may affect the surveyed premises that would be revealed by a Title Examination. The undersigned assumes no liability for the use of unauthorized copies of this Plat of Survey, nor for any use, or reliance upon, by persons other than those specifically named herein for the intended purpose of this Survey.

Land Survey of

Robert L. Josie, P.S. Registered Professional Land Surveyor No. 8167





ADJACENT OWNER PARCEL DATA

A1 - PPN 02-415400 - Sublot No. 17 (in part) - Steven W. Tan and Jane M. Tan - Volume 845, Page 118
A2 - PPN 02-310160 - Sublot No. 17 (in part) - Stephen M. Rao and Rebeca A. Winner - IN 201300862804 - Volume 1954, Page 3334 (Parcel B)
A3 - PPN 02-310150 - Sublot No. 16 - Stephen M. Rao and Rebeca A. Winner - IN 201300862804 - Volume 1954, Page 3334 (Parcel A) - 8390 Summit Drive A4 - PPN 02-310140 - Sublot No. 15 (in part) - Stephen M. Rao and Rebeca A. Winner - IN 201300862804 - Volume 1954, Page 3334 (Parcel C)
A5 - PPN 02-371450 - Sublot No. 15 (in part) - Theodore J. Wochna and Cynthia A. Wochna - Volume 1466, Page 127 - IN 200200624111
A6 - PPN 02-371440 - Sublot No. 14 - Theodore J. Wochna and Cynthia A. Wochna - Volume 1466, Page 127 - IN 200200624111 - 8406 Summit Drive

DBK PLAT NO.: 891 2015